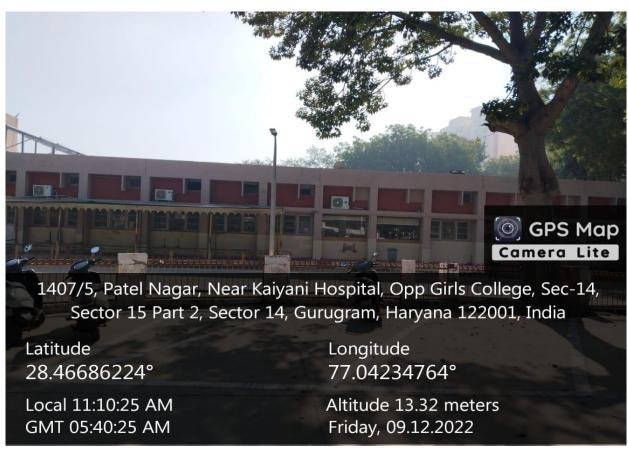
#### **MAIN BUILDING**





## **ADMINISTRATIVE BLOCK**



### **CONFERENCE HALL**



## **LIBRARY**



F28V+P4F, Sector 15 Part 2, Sector 14, Gurugram, Haryana 122001, India

Latitude 28.46640234°

Local 01:04:23 PM GMT 07:34:23 AM Longitude 77.04280559°

Altitude 13.32 meters Friday, 09.12.2022



F28V+469, Sector 15 Part 2, Sector 15, Gurugram, Haryana 122022, India

Latitude 28.46620997°

Local 12:48:03 PM GMT 07:18:03 AM Longitude 77.04287886°



F28V+469, Sector 15 Part 2, Sector 15, Gurugram, Haryana 122022, India

Latitude

28.46620206°

Local 12:47:14 PM GMT 07:17:14 AM Longitude 77.04288133°

Altitude 13.32 meters Friday, 09.12.2022



F28V+469, Sector 15 Part 2, Sector 15, Gurugram, Haryana 122022, India

Latitude

28.46620612°

Local 12:47:35 PM GMT 07:17:35 AM Longitude

77.04288015°

# **READING HALL**



## **PARK**



### **COMMERCE BLOCK**



Govt Girls College M G. Road / Anamika Enclave, Sector 15 Part 2, Sector 14, Gurugram, Haryana 122001, India

Latitude 28.46662397°

Local 11:11:22 AM GMT 05:41:22 AM Longitude 77.04211628°

Altitude 13.32 meters Friday, 09.12.2022



Adjacent to Govt. College, 18, Mehrauli Rd, Sector 15 Part 2, Sector 14, Gurugram, Haryana 122001, India

Latitude 28.46640747°

Local 11:11:58 AM GMT 05:41:58 AM Longitude 77.04210404°

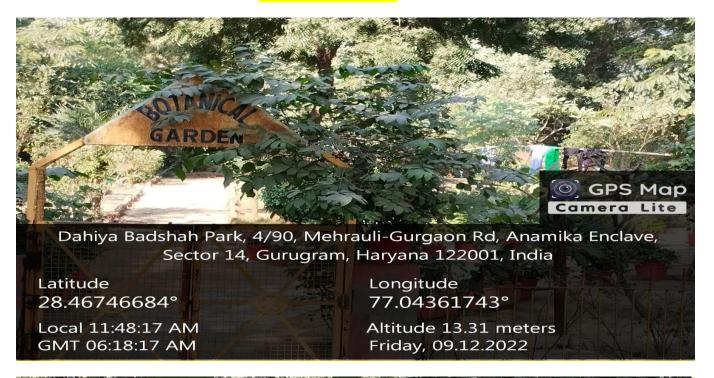
### **ARTS BLOCK**



# **COMPUTER SCIENCE AND BIOTECH BLOCK**

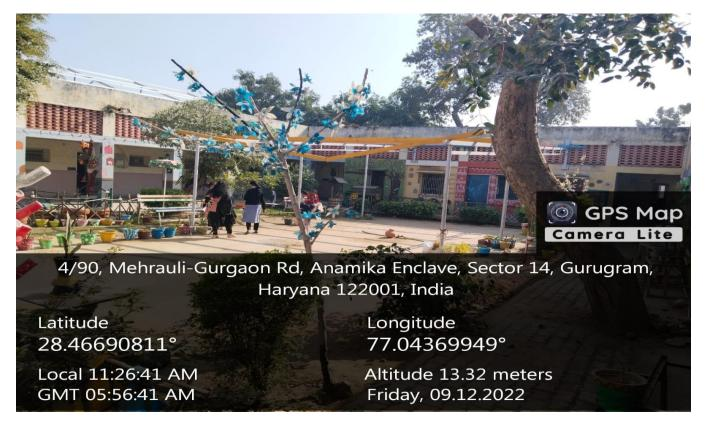


#### **BOTANICAL GARDEN**






#### **HOME SCIENCE BLOCK**






### **SCIENCE BLOCK**







#### **NEW SCIENCE BLOCK**



#### **MUSIC DEPARTMENT**

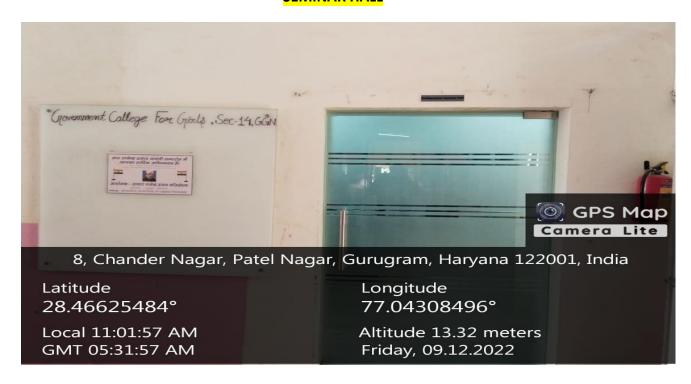


#### **DIGITAL LOUNGE**





## **SEMINAR HALL**










## **DISPENSARY**



# **MULTIOURPOSE SEMINAR HALL**








## **CANTEEN**





8, Chander Nagar, Patel Nagar, Gurugram, Haryana 122001, India

Latitude 28.46606555°

Local 11:14:43 AM GMT 05:44:43 AM Longitude 77.04255387°

Altitude 13.32 meters Friday, 09.12.2022



8, Chander Nagar, Patel Nagar, Gurugram, Haryana 122001, India

Latitude 28.46602943°

Local 11:14:59 AM GMT 05:44:59 AM Longitude 77.04240082°

## **PARKING**





Longitude

77.04238407°

Altitude 13.31 meters

Friday, 09.12.2022

Altitude 13.31 meters

Local 11:08:27 AM

Latitude

28.46698437°

Local 11:09:59 AM GMT 05:39:59 AM